

3CCR § 10202,10206, 10505

OCAL PARCEL APPLICATION

Page 1 of 6

Find all forms at www.ccof.org/documents. Send completed forms to inbox@ccof.org.

Operation Name: Applicants for OCal certification: Complete this form to describe your parcels used for OCal cannabis production. Certified operations: Complete this form to add a new parcel to your OCal certification (including land adjacent to existing parcels). This form and supporting documents (map, land history) must be reviewed by CCOF prior to inspection of a new parcel. Submit this form and supporting documents to the CCOF office. See our Add Acreage Instructions available at www.ccof.org/documents for fees and other details. A. Parcel Location and Cannabis Complete a **separate copy** of this form for each: Physically separate, non-adjacent area you wish to certify. Area with a different OCal eligibility date, even if adjacent. Parcel name or code: 1) Block/lot number(s), or greenhouse/shadehouse numbering, if applicable: Street address: County: City: State/Province: Country: County Assessor's parcel number (APN), Section/ Township/ Range, or other legal description: Geographical coordinates or latitude/longitude (in decimal form), and/or additional location information, such as cross street/road: At this parcel, when do you expect to begin harvesting cannabis that you wish to market as OCal? MM/DD/YY Cannabis harvested prior to inspection cannot be certified. 7) Parcel acreage (Total acres to be certified OCal at this location): Include all acreage that you plan to use for OCal cannabis production. Exclude non-production areas (e.g. homes, parking areas, post-harvest handling/storage locations). List strains currently grown (or planned to be grown) on this parcel, and the acreage for each strain. This is how your cannabis will be listed on your CCOF Client Profile. Attach an additional list if necessary. If you prefer your Client Profile to only list "cannabis," you may refrain from listing the strains and instead list the total acreage of cannabis grown on this parcel. # of Acres Strain # of Acres **Strain** 9) Is production at this parcel in containers (not in the ground)? No ☐ Yes. Complete or update OCal 3.1 Container & Greenhouse/Shadehouse Production. 10) Are there existing installations of lumber treated with arsenate or other prohibited materials within the boundaries of this parcel? Lumber treated with prohibited materials may not be used for new installations or replacement purposes in contact with soil or cannabis. ☐ No. Skip to section B. Yes. Identify all treated lumber on parcel map (see section C below) AND complete or update OCal 6.0 Production. a) Describe existing treated lumber (e.g. endpost, trellis, stakes, etc.):

×

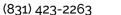
OCALB03, V1, R3, 03/14/2022

ccof@ccof.org











Page 1 of 6



Find all forms at www.ccof.org/documents. Send completed forms to inbox@ccof.org.

Page 2 of 6

b) Date of installation:

B. Adjacent Land Use and Buffer Zones

OCal parcels must have distinct boundaries (borders). Buffer zones are areas located between land maintained under OCal or NOP certified organic management and an adjacent land area not maintained under OCal or NOP certified organic management. They must be managed according to OCal standards and must be sufficient to prevent contamination of OCal land and cannabis by prohibited materials applied to adjacent land, and/or by products produced by genetic engineering (e.g. GMO seed). Notify CCOF immediately of any application or drift of a prohibited material to OCal land or cannabis.

1) Describe all adjacent land uses and buffer zones surrounding this parcel.

	Adjacent Land Use			Buffer	Is Cannabis
Border	(cropland, open land, residential, etc.)	Organic /OCal (Y/N)	Buffer Zone Type (farm road, grass strip, canal, etc.)	Width (ft)	Grown in Buffer Zone? (Y/N)
N					
S					
E					
w					

C. Maps

D.

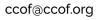
1)

Our Parcel Maps Guide is available at <u>www.ccof.org/document</u> Attach an 8 1/2" x 11" (standard page size) map of the parcel lists	ed above. Maps utilizin			er,
acceptable maps also include Assessor's Parcel Maps or other maps parcel. Include all of the following on your map:	iaps urawn to scale tha	clearly snow the	e boundaries of the	
☐ Directional arrow (N/S/E/W).				
Parcel boundaries outlining the entire area intended for certific production. Exclude non-production areas (e.g. homes, parkir				
☐ Notation of total parcel acreage.				
☐ Permanent identifiers (if applicable): numbering or names of b	locks/lots, greenhouse/s	hadehouses, pad	docks, etc.	
☐ Nearest public roads and other landmarks used to navigate to	the parcel (railroad trac	ks, buildings, etc.)	l	
Other areas associated with your OCal operation (e.g. nursery handling locations, etc.)	/ production, storage are	as for materials a	nd/or crops, post-harves	t
☐ Adjacent land uses (for example: "non-OCal cannabis," "nono	rganic walnuts," "non-org	ganic pasture," "re	sidential," etc.).	
Location and width of buffer zones (areas between the OCal pmanagement). Indicate if cannabis will be grown in the buffer		nt land not under (OCal/organic	
☐ Natural resources (such as waterways, woodlands, riparian ar corridors, etc.)	eas, windbreaks, benefi	cial habitat, conse	rvation areas, wildlife	
☐ Existing installations of treated lumber.				
Land History & Activities				
To sell or represent crops as 'OCal,' there must not have been any years preceding the date of harvest. For container systems built a boundaries and materials used within containers. Failure to prove recognize any of the land use history provided.	and maintained on land,	this includes the la	and within the parcel	
When did you begin managing this parcel?	M:	D:	Y:	
(The date you bought, began leasing, or otherwise became response	onsible for management	of the land)		

OCALB03, V1, R3, 03/14/2022 Page **2** of **6**

www.ccof.org



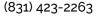


2) Is this parcel currently certified OCal or organic?

Yes. Skip to section E. No. Complete this section.











3CCR § 10202,10206, 10505

OCAL PARCEL APPLICATION

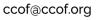
Find all forms at $\underline{www.ccof.org/documents}$. Send completed forms to $\underline{inbox@ccof.org}$.

Page 3 of 6

3)	☐ Yes. Skip to section E.	rcel in containers AND on perm No, all production is in-ground is in-ground is in containers on land OR of	ound. Comple	te this section.		,	'n
4)	•	d Material application (DLPM):	л а реппеав	M:	D:	•	Y:
•,		on of any prohibited material, in	ncluding fertili				
5)	Material(s) applied on the	DLPM:					
6)	person(s) who had control	he parcel for the entire past throof the parcel prior to your man	agement. Att	ach additional pa	ages if neces	ssary.	ago), identify the
		had control of the parcel for the	past three y	ears (or since the	e DLPM if <	3 years).	
	Owner or Manager (check one)	cnea	Name			Start Date (MM/YY)	End Date (MM/YY)
	☐ owner ☐ manager						
	owner manager						
	owner manager						
7)	What crop production or o	ther activities have occurred on	this parcel d	uring the past th	ree years (o	r since the DLPM	l if < 3years)?
	☐ Fallow		M:	Y:	то	M:	Y:
	☐ Cover cropping		M:	Y:	то	M:	Y:
	☐ Pasture		M:	Y:	то	M:	Y:
	☐ Production of crops (lis	t crops grown in box below)	M:	Y:	то	M:	Y:
	☐ Other (describe in box	below)	M:	Y:	то	M:	Y:
	a) Additional information	regarding the activities listed a	bove:				
8)	certification (e.g. herbicide under the same CA pestic No. Skip to section E.	shibited materials of any kind be se or other prohibited materials a ide use reporting site ID)? Yes. Complete this section ding names of materials used a	applied to blo	cks or lots assoc	ciated with th	ne same APN, or	to land contained

OCALB03, V1, R3, 03/14/2022













Find all forms at www.ccof.org/documents. Send completed forms to inbox@ccof.org.

Page 4 of 6

E. Verification of Land History & Activities

Your land cannot be certified OCal until all land history documentation is complete, the parcel has been inspected, and the inspection report reviewed. To establish land history CCOF may require additional verification from other sources such as Pesticide Use Reporting, or contract materials applicators. Making a false statement to a certifying agent may result in denial of certification

	pursuant to 3 CCR § 10505.
-	Provide one of the following to verify land history.
	 If the field is currently certified organic or certified OCal, provide both of the following:
	☐ A copy of a current organic certificate or OCal certificate listing that field/parcel
	☐ Verification there has been no lapse in organic or OCal management (for example, written confirmation from current certifier completed Affidavit of Land History covering relevant time period, etc.)
	 If the field is not currently certified organic or certified OCal, provide one of the following:
	☐ One or more copies of the Affidavit of Land History, signed and dated by each person identified in question F6 above, OR
	☐ Alternative documents, signed and dated by each person identified in question F6 above, which contain all of the information requested in the Affidavit of Land History
-	For container systems : Provide one of the following:
	The parcel will be evaluated for certification for future container production only.
	• If all production at the parcel is in a container system built or maintained on land , provide the appropriate land history as noted in one of the two bullet points above, AND :
	☐ A statement signed and dated by an authorized representative of your operation listing:
	1) The planting date for your current container-grown cannabis and
	 The full names of all materials used or applied from that date through the present, including the growing media/substrate and all fertility, pest control, and other materials used to date.
	• If all production at the parcel is in a container system on <u>permanent, solid, impermeable flooring</u> , provide the following:
	☐ A statement signed and dated by an authorized representative of your operation listing:
	1) The planting date for your current container-grown cannabis and

3) A description of the removal of potential contamination sources prior to transition to OCal production.

and all fertility, pest control, and other materials used to date, and

2) The full names of all materials used or applied from that date through the present, including the growing media/substrate

OCALB03, V1, R3, 03/14/2022

ccof@ccof.org









Find all forms at www.ccof.org/documents. Send completed forms to inbox@ccof.org.

Page 5 of 6

OCal Affidavit of Land History

- This document is your attestation of materials applied to the land during your management control and is necessary to determine the parcel's eligibility for OCal certification. If you have a special situation regarding verification of land use, contact CCOF to discuss it.
- Where more than one party must attest to activities, use additional copies of this OCal Affidavit of Land History.
- To establish land history, CCOF may require additional verification from government agencies (e.g. Pesticide Use Reporting) or other sources (e.g. contract materials applicators). Making a false statement to a certifying agent may result in denial of certification pursuant to 3 CCR §10505.

Α.	This Affidavit of Land History pertains to the following parcel:						
	Parcel name: Placel/let numbers or greenhouse/shadebouse numbering if applicable:						
	Ç	Block/lot numbers or greenhouse/shadehouse numbering, if applicable:					
	Parcel Acreage:						
	Street address:						
	City:	County:	State:	Country:			
		s or latitude/longitude; County Assesso /Range (S/T/R), or other parcel location					
В.	I have direct and compr	rehensive knowledge of the activitie	es and materials applied to t	he parcel named above from:			
		through	<u>-</u>				
	MM/DD/YY	MM/DD/YY					
	I have this knowledge b						
		☐ I owned the parcel and controlled activities taking place there during this time period.					
		arcel and controlled activities taking pla	ace there during this time peri-	od.			
	Other (describe):						
C.	Attestation of Material L	Jse:					
>	The CDFA OCal standard prohibited materials.	ds require that land used for OCal pro	duction complete a three-year	transition free of applications of			
>		attest to all materials used during the ion currently manages the parcel, but		n part B above, including the current ed more than 3 years ago.			
>	List the full product brand name, manufacturer name, and application date for all materials applied to this parcel during the relevant time period, including, but not limited to: fertilizers, pest or disease control materials, herbicides, compost and manure, seed treatments (including coatings, pelleting materials, and inoculants), growing media (e.g. substrate, planting mix, potting soil), adjuvants, etc.						
	During the time period listed in part B above (excluding dates more than 3 years ago, if applicable), I attest the following: No materials of any kind were used (including during the current crop cycle, if applicable).						
	All materials used (including during the current crop cycle, if applicable) are listed in the Table of Materials Used on the following page.						
		d (including during the current crop cyc turer names and application dates.	cle, if applicable) are listed on	attached pages, including full			
	I attest that the information above is complete and correct to the best of my knowledge. I understand that making a false statement to a certifying agent may result in denial of certification pursuant to 3 CCR §10505.						
	Name (Print):		Title:				
	Company:						
	Email:	Email: Phone:					
	Signature:		Date:				



















3CCR § 10202,10206, 10505

Find all forms at www.ccof.org/documents. Send completed forms to inbox@ccof.org.

Page 6 of 6

D. Table of Materials Used

Parcel name:

This is a list of all materials (fertilizers, pest or disease control materials, herbicides, compost and manure, seed treatments (including coatings, pelleting materials, and inoculants), growing media (e.g. substrate, planting mix, potting soil), adjuvants, etc.) used at this parcel during the time period indicated in section B of the parcel's Affidavit of Land History.

adjuvants, etc.) used at this parcel during the	Full Manufacturer Name	Application Date(s)	Туре





www.ccof.org



